Removal of the Exit 21 Off-Ramp on I-84 EB State Project No. 0151-0340

Preliminary Design Meeting October 25, 2023



Meeting Agenda

- Project Team Introduction
- The New Mix: Overview & Breakout Projects
- Removal of Exit 21 Off-Ramp on I-84 Eastbound (EB) in Waterbury
 - Project Need
- Project Introduction
 - Project Location
 - Proposed Design
- Construction Cost / ROW
- Public Outreach / Next Steps
- Questions



Project Leadership Team

Connecticut Department of Transportation

- Michael N. Calabrese, PE, Division Chief
- Nilesh Patel, PE, Principal Engineer
- Jonathan Dean, PE, Project Manager
- Joe Belrose, EIT, Project Engineer
- Zachary Guarino, ROW Coordinator

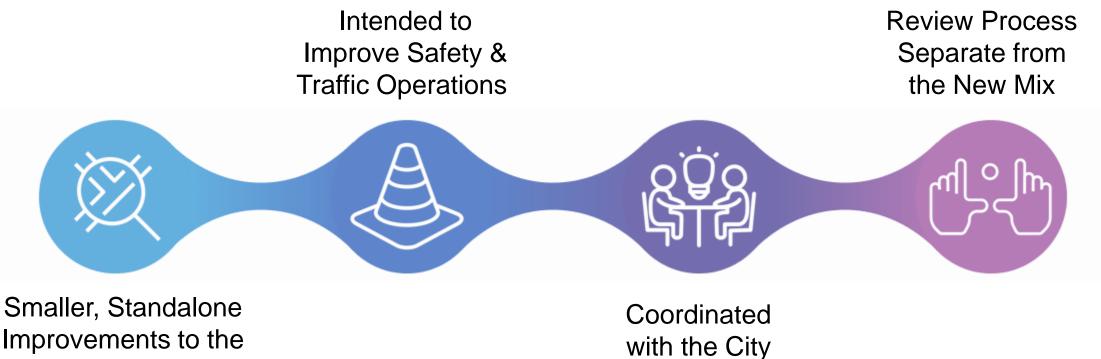
HNTB Corporation

- Rudy Franciamore, PE, Project Manager
- David Schweitzer, PE, Technical Advisor
- Samantha Scharpf, PE Project Engineer
- Patrick Etter, EIT Project Engineer
- David Giel, PE, PTOE Traffic Engineer



- Long-term plan for the future of the Mixmaster
- Analyze rehabilitation and replacement options that:
 - Modernize
 - Improve safety & function of local roadway network & the interchange
 - Reduce congestion
 - Align with economic development & community plans
- Projects will occur over time





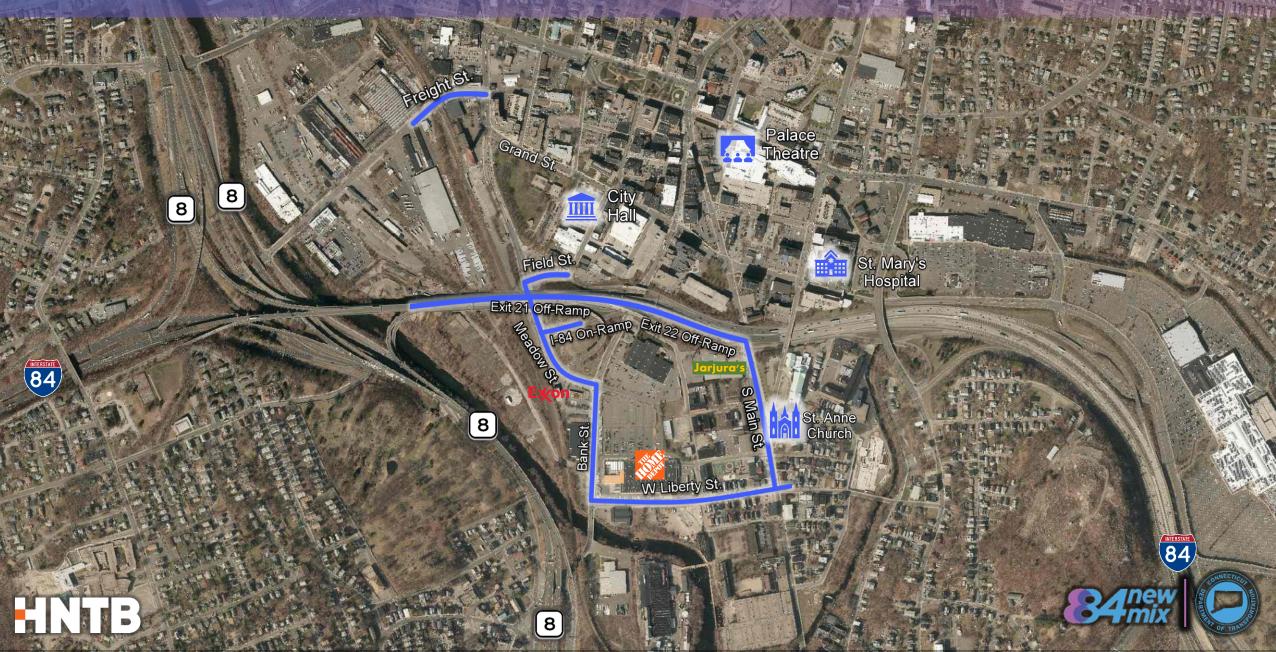
Highway & Local **Roadway Network**

with the City of Waterbury



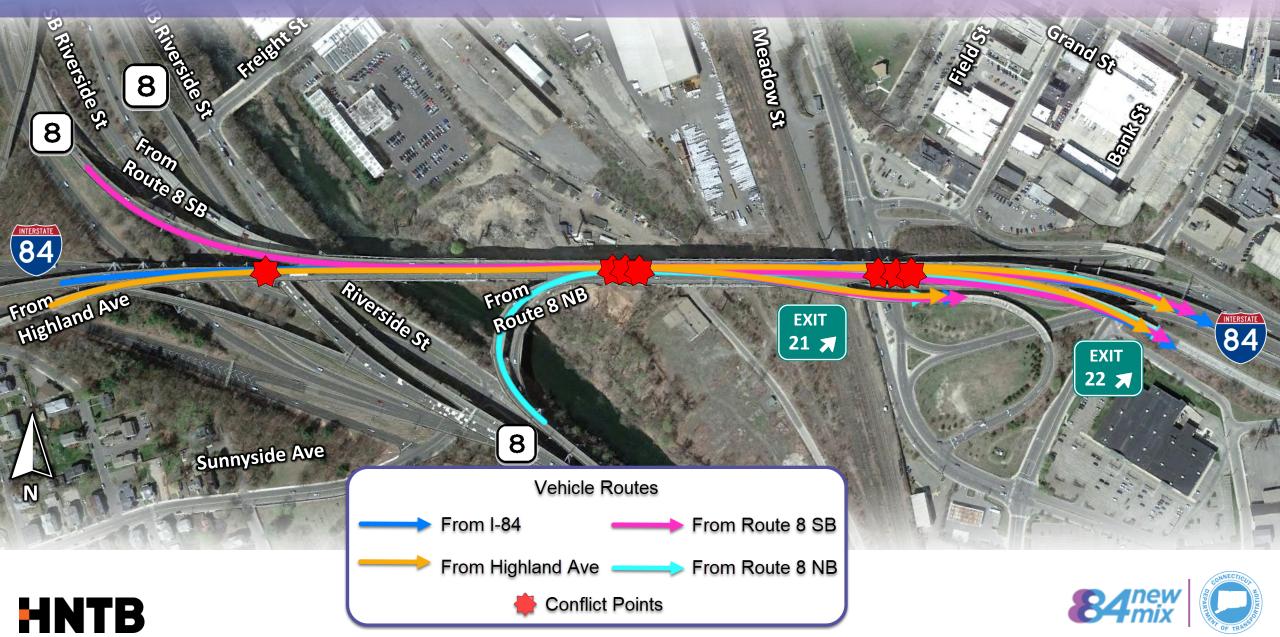


Location Map



Removal of the Exit 21 Off-Ramp on I-84 EB Project Need

Project Need: Current Issues



Project Need: Congestion (2017)







2031: Conditions with Exit 21 Off-ramp Open (No Build)





oration





Project Need: Summary



- Substandard distances for Ramp Merges/ Weaves/ Diverges
- High Crash Location
- Recurring Congestion
- Deficient Traffic Operations
- Bridge in Poor Condition



Proposed Design Project Purpose & Components

Project Goals

Improve:

• Safety on I-84 EB in the vicinity of Exits 19-22

• Traffic Operations on I-84 EB in the vicinity of Exits 19-22

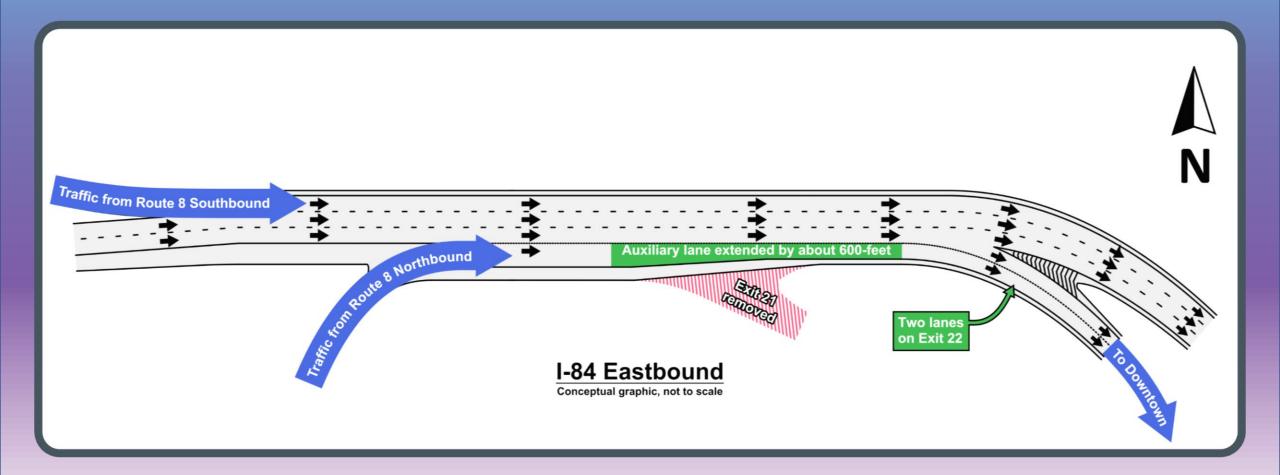
• Traffic Operations for the local roads within the study area

• Air Quality (Reduction of idling cars)





Solutions: Close Exit 21 & Lengthen Auxiliary (Weave) Lane



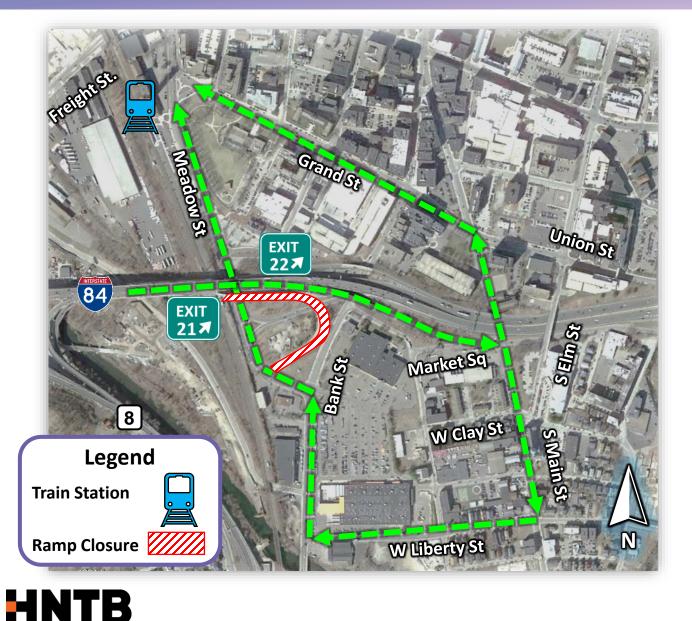




2031: Conditions with Exit 21 Off-Ramp Closed (Build)



New Local System Circulation

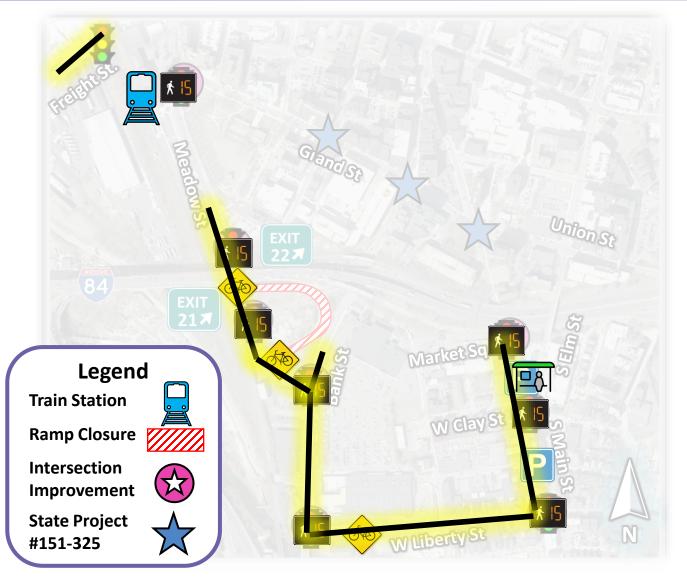


I-84 EB Exit 22:

- South Main Street to
 - Grand Street
 - West Liberty Street/Bank
 Street/Meadow Street



Local Project Limits & Improvements



Improvements:

Traffic Signal Upgrades

Formalized Parking



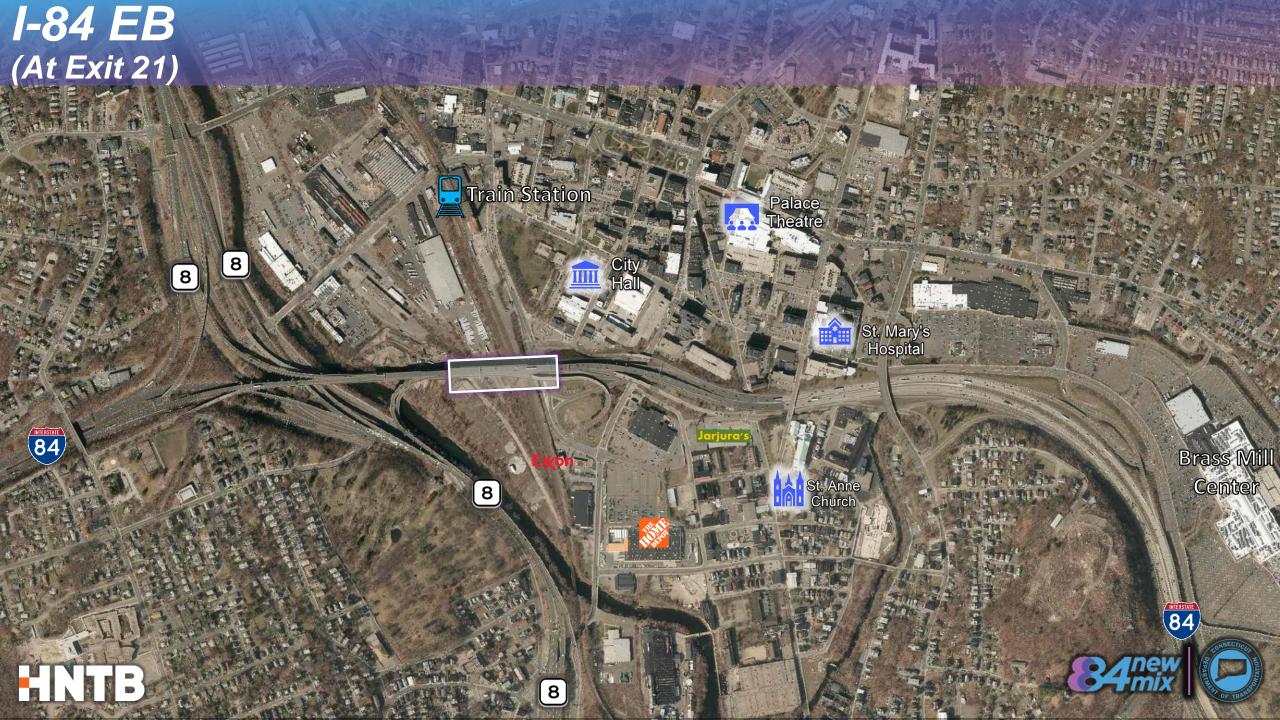
• Bike/Ped/Transit Amenities



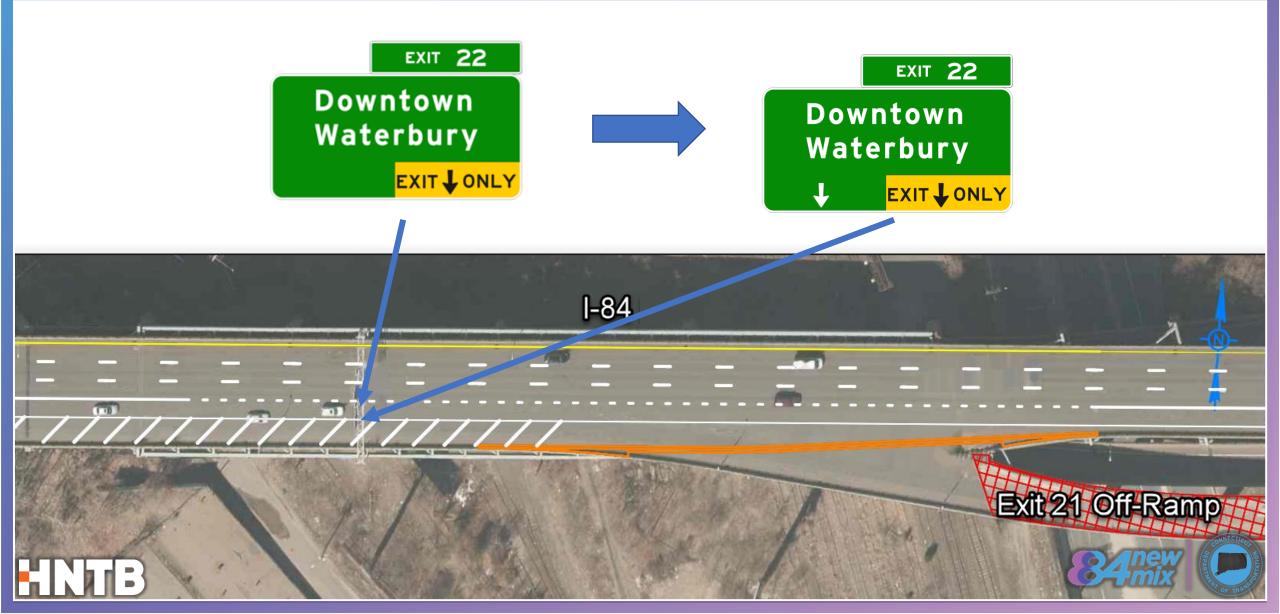
 Pavement Restoration & Pavement Markings







I-84 EB (At Exit 21)



I-84 EB (At Exit 22)

ENTE

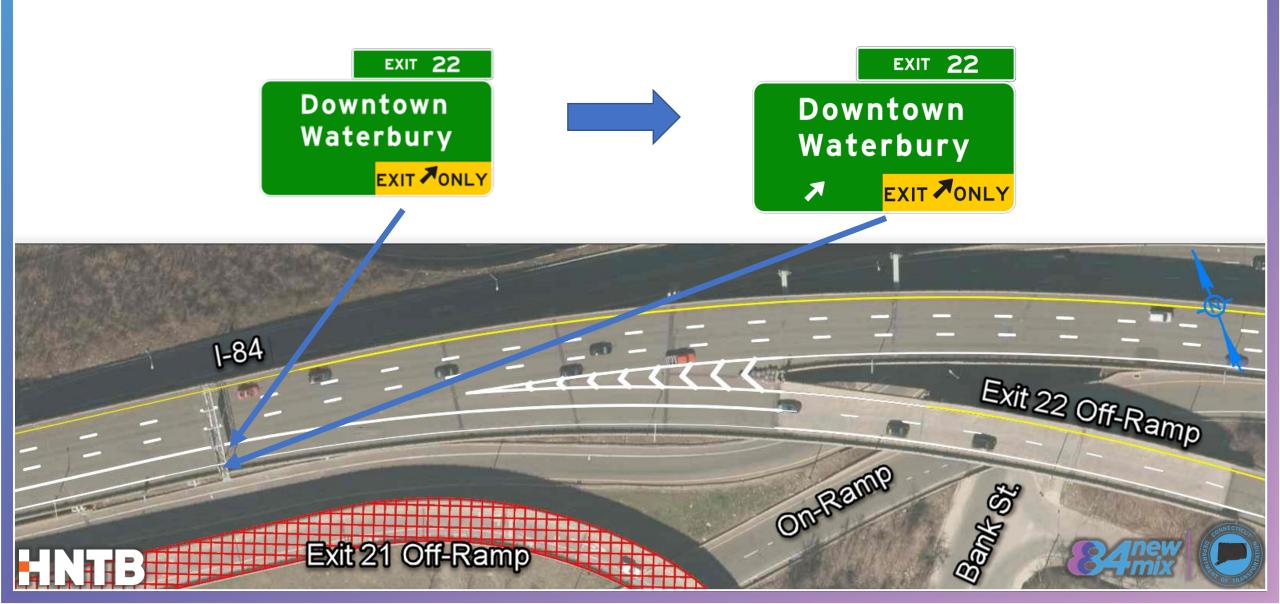
B4mer

Palace Theatre

> St. Mary's Hospital

st. Anne Church City Hall





I-84 EB - Exit 22/ Market Square (At South Main St.)

ERIE

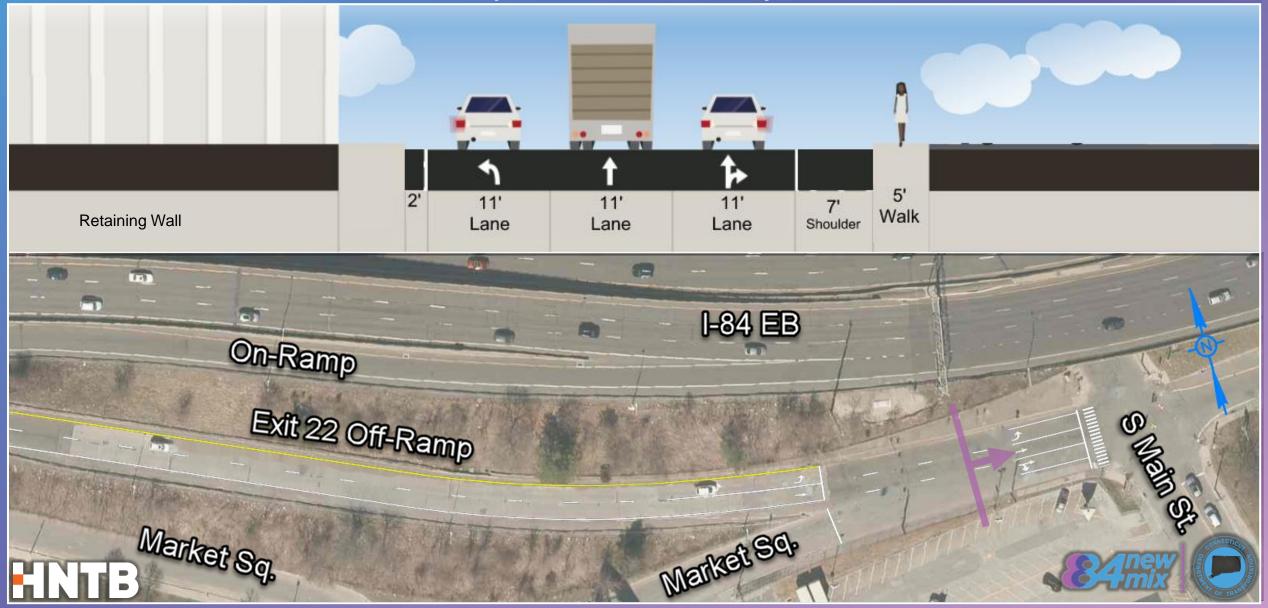


Palace Theatre

> St. Mary's Hospital

t. Anne Church

I-84 EB - Exit 22/ Market Square (At South Main St.)



West Liberty Street (West of Benedict Street)

ERIE

Palace Theatre

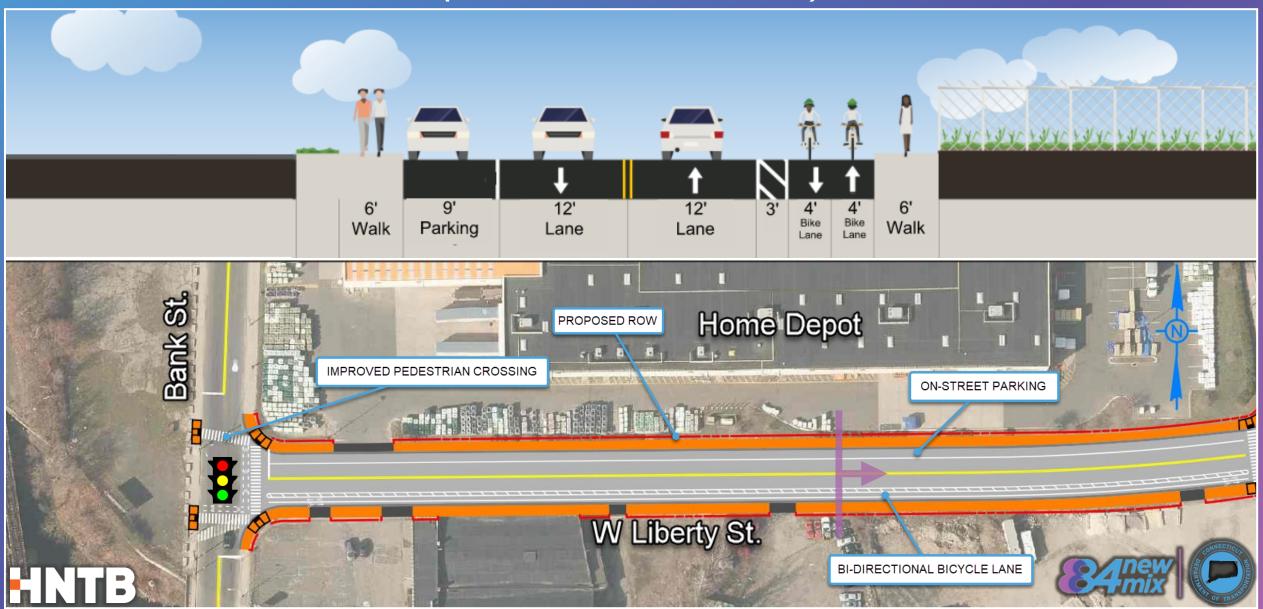
> St. Mary's Hospital

> > 84 mix

it. Anne Church

Ha

West of Benedict Street)



West Liberty Street (East of Benedict Street)

ERIE

Palace Theatre

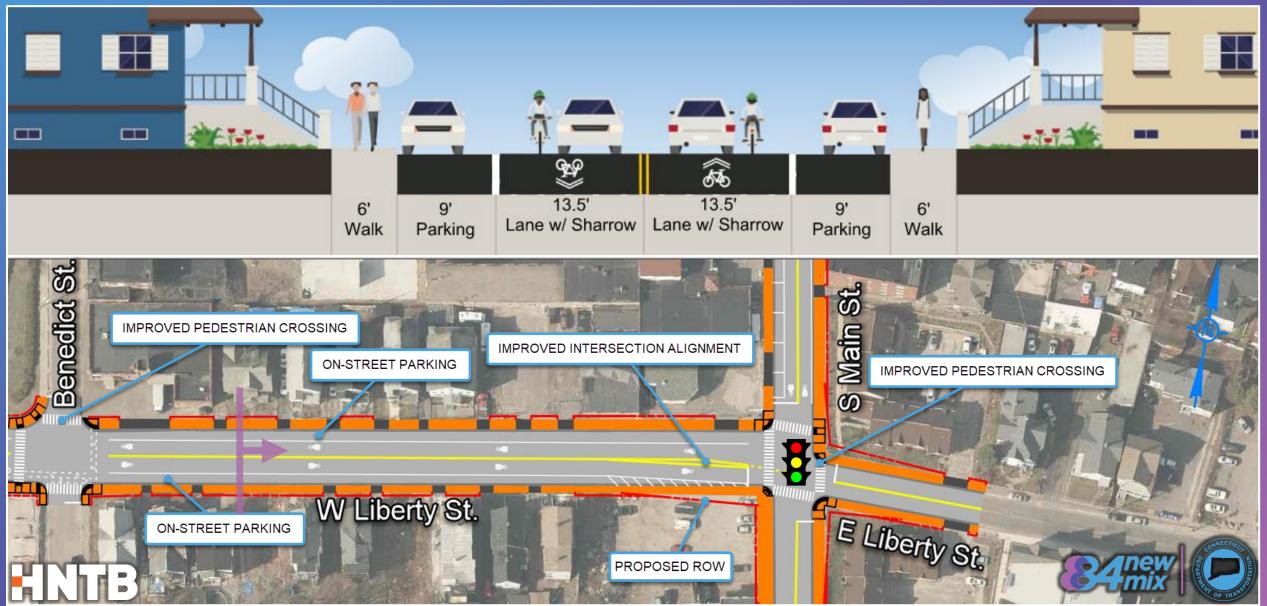
> St. Mary's Hospital

> > 34 mix

. Anne hurch

-a

West Liberty Street (East of Benedict Street)



South Main Street (South of Clay Street)

ERHE

Palace Theatre

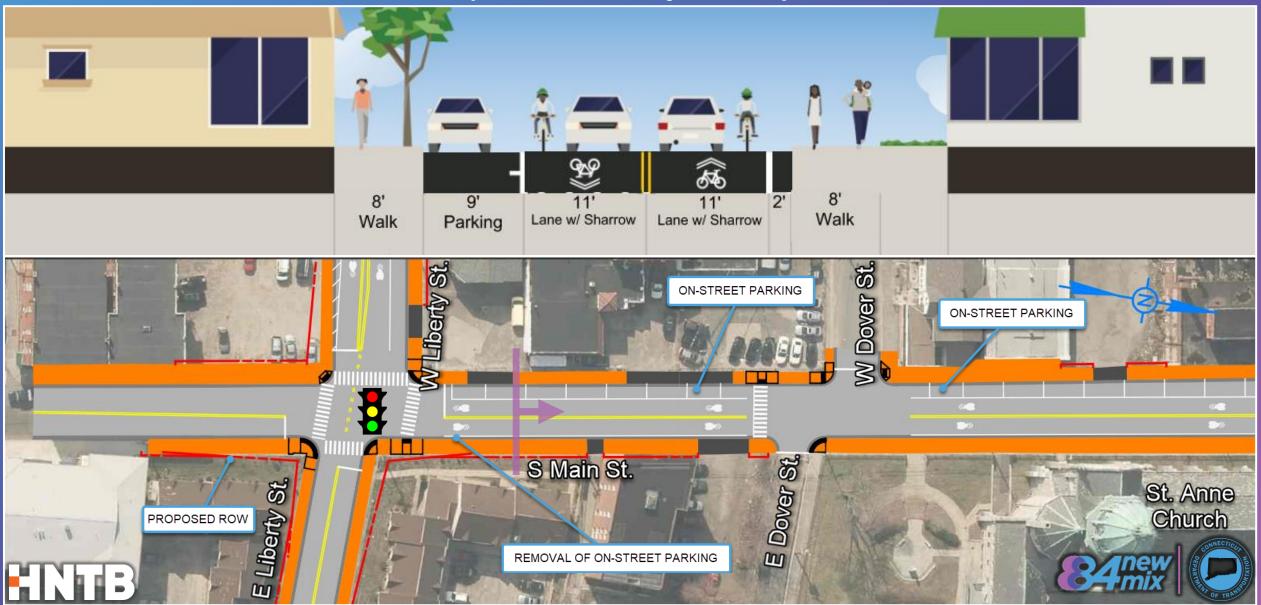
> St. Mary's Hospital

> > **34**ne

St. Anne Church

Ha

South Main Street (South of Clay Street)



South Main Street (North of Clay Street)

ERIE



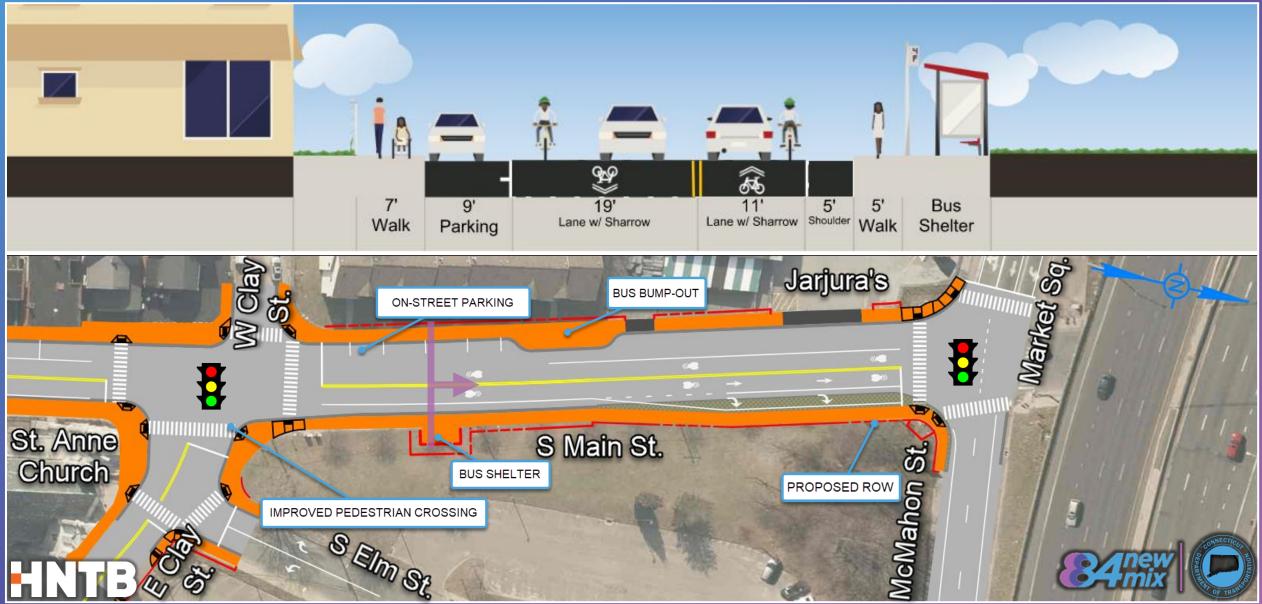
Palace Theatre

> St. Mary's Hospital

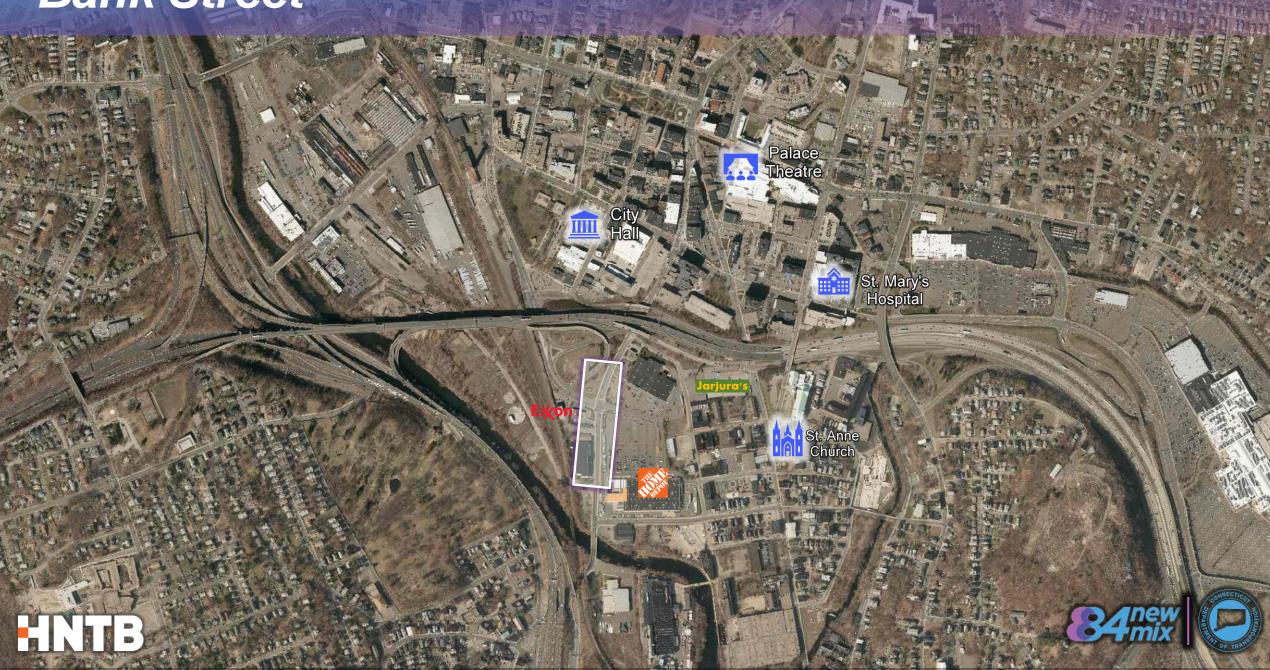
t. Anne Church 1

Ha

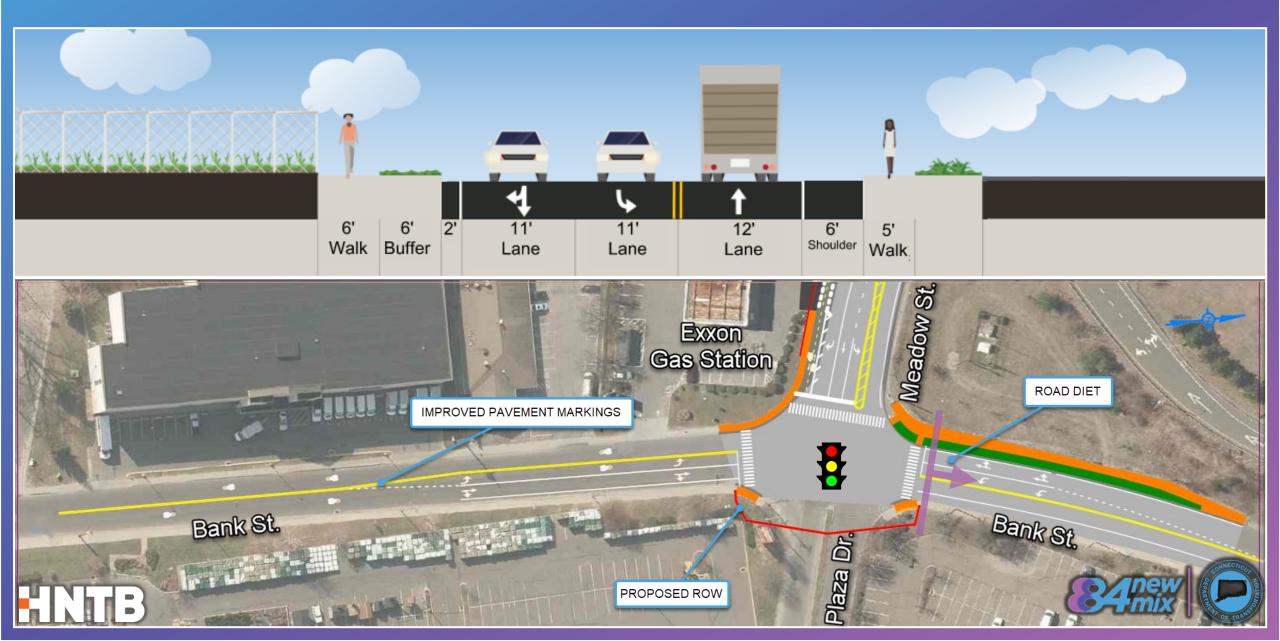
South Main Street (North of Clay Street)



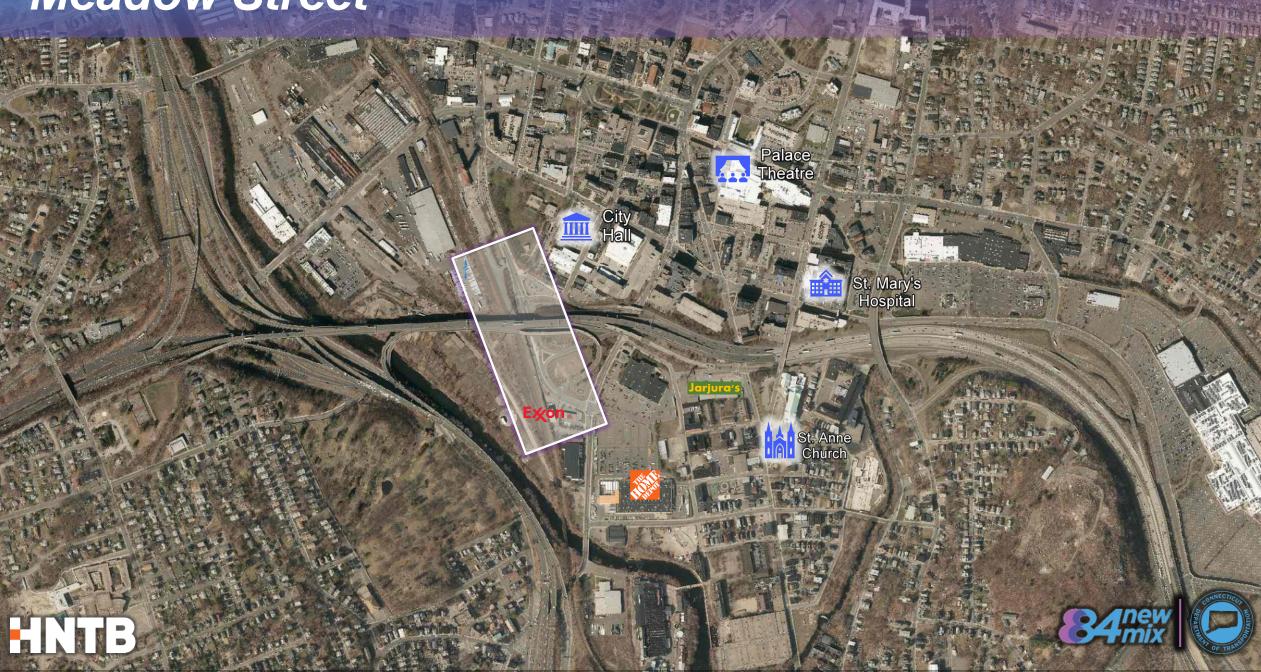
Bank Street



Bank Street



Meadow Street



Meadow Street (Existing))



Meadow Street (South of I-84 EB On-Ramp)

ERIE

Palace Theatre

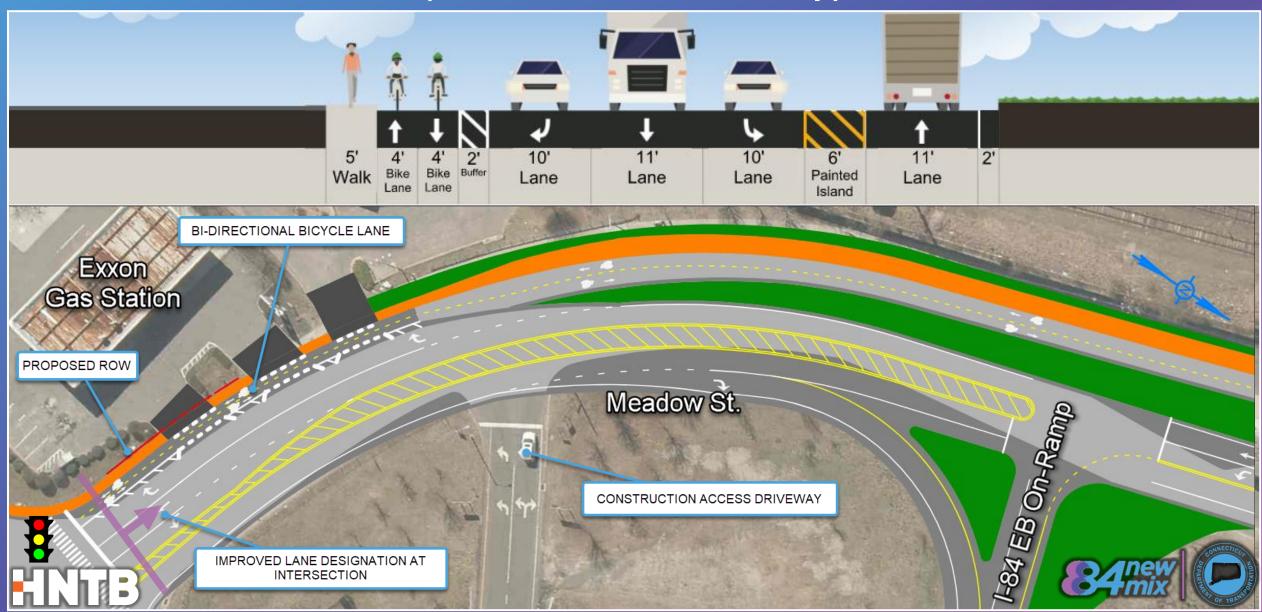
> St. Mary's Hospital

> > 84 mix

St. Anne Church

Hal

Meadow Street (South of I-84 EB On-Ramp)



Meadow Street (North of I-84 EB On-Ramp)

ERIE

Palace Theatre

> St. Mary's Hospital

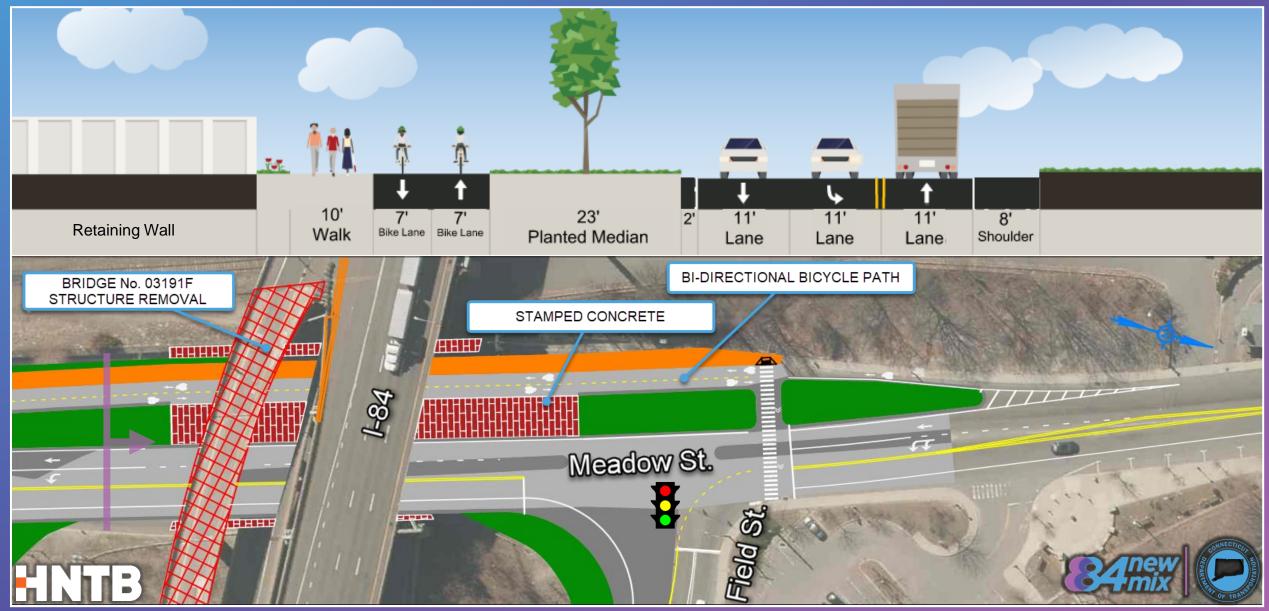
> > 84 mix

Stall?

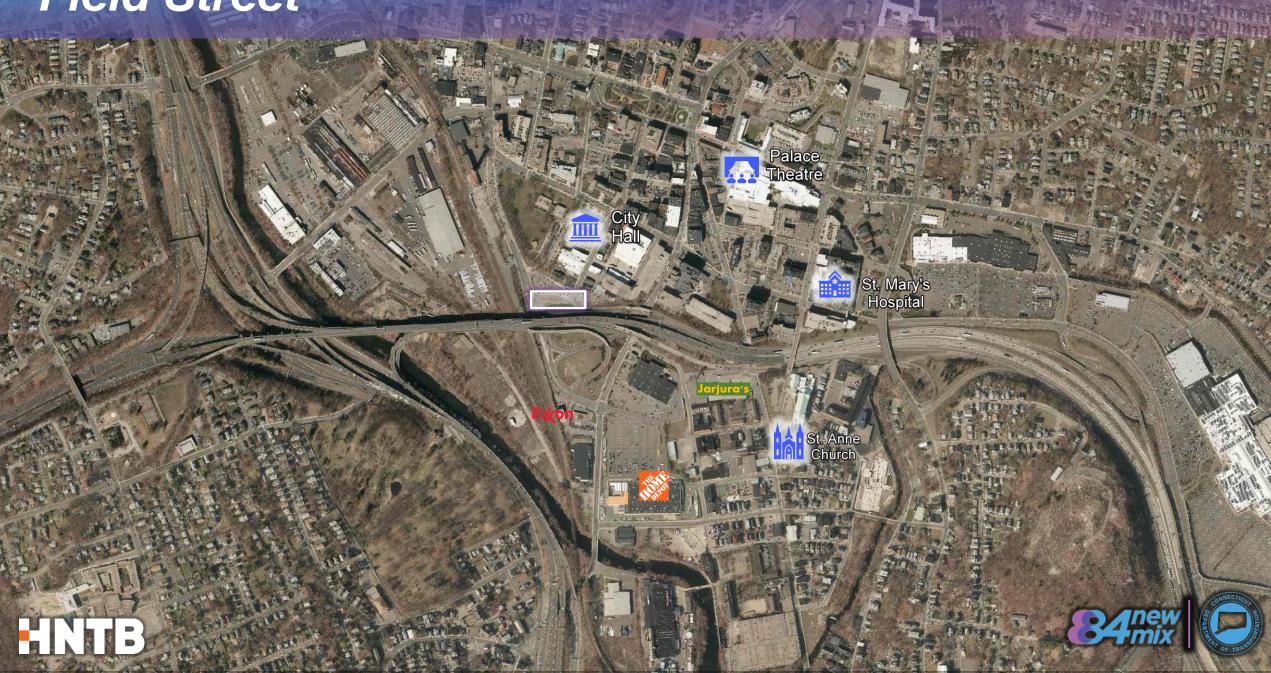
St. Anne Church

Hal

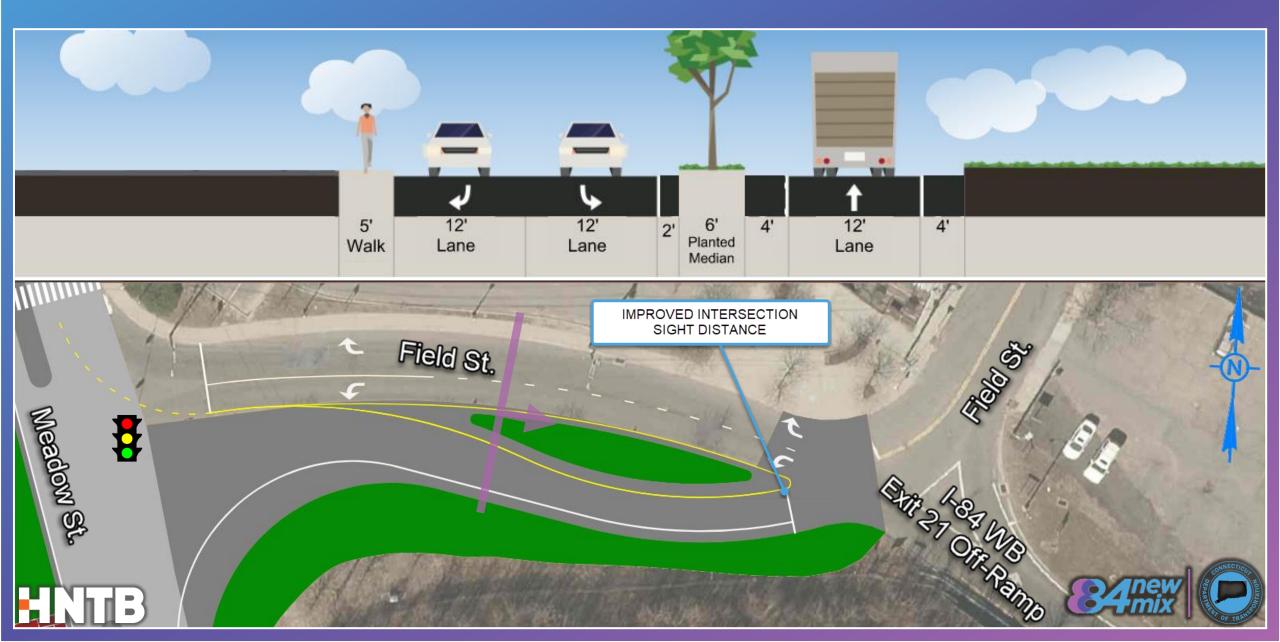
Meadow Street (North of I-84 EB On-Ramp)



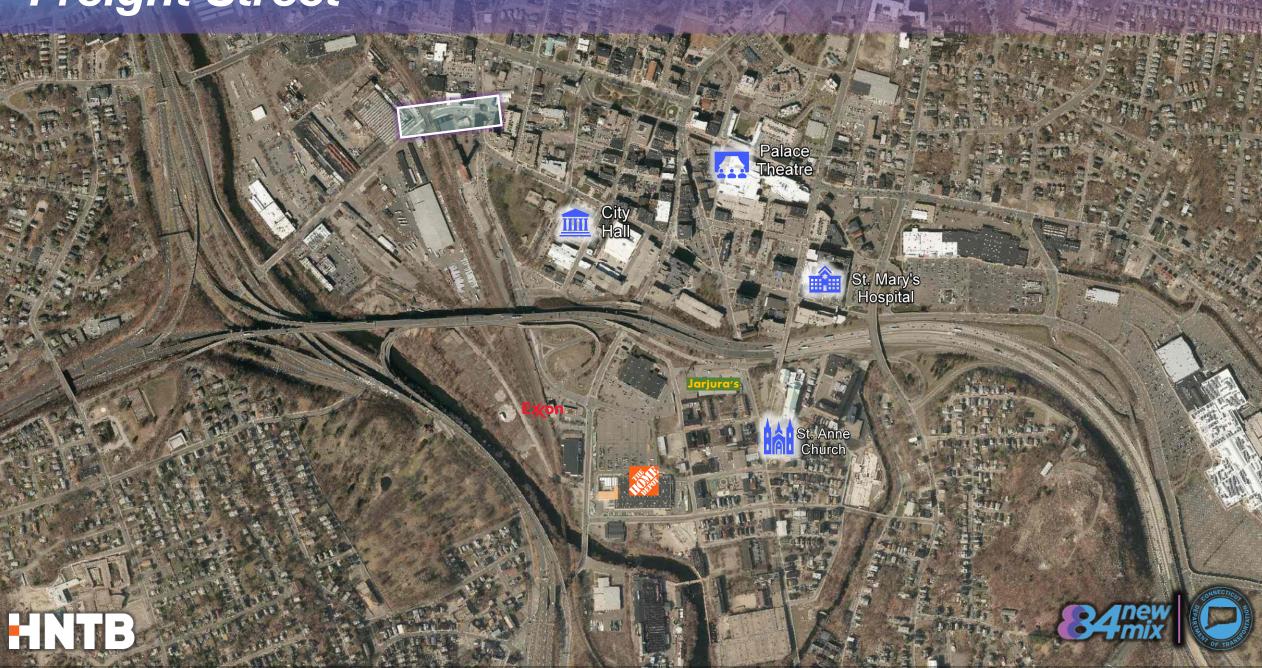
Field Street



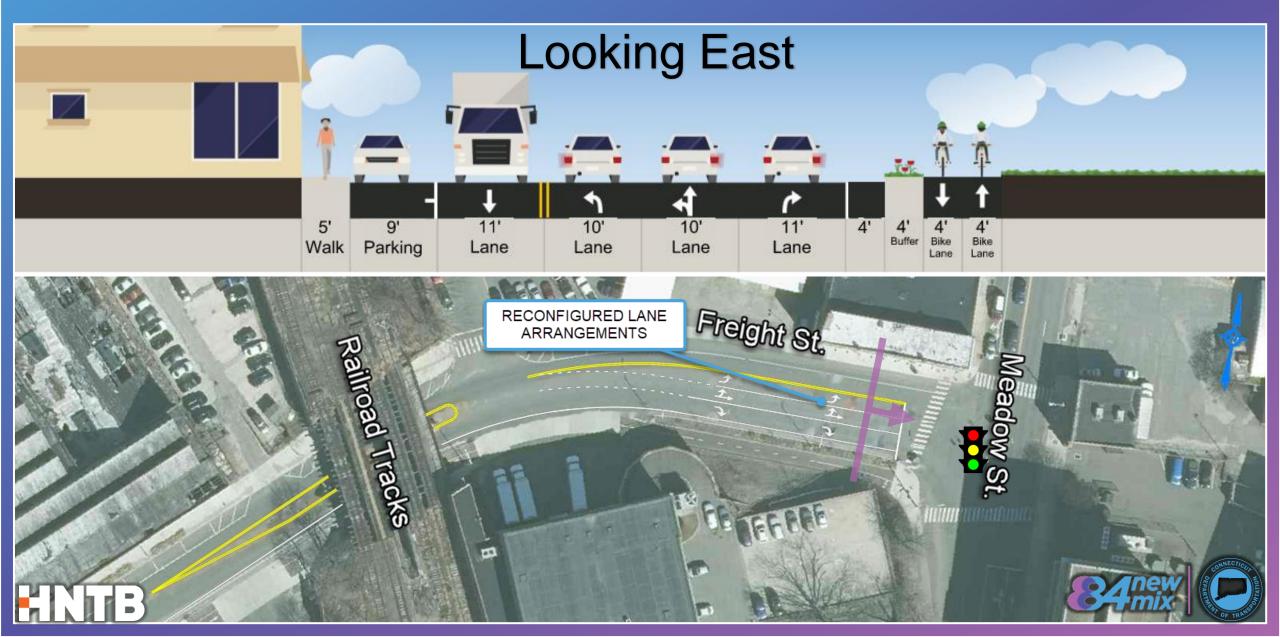
Field Street



Freight Street



Freight Street



Rights of Way



 28 Construction Easements

<u>Permanent</u>

- 3 Partial Acquisitions
- 6 Traffic Easements
- 3 Easements for Intersection Sight Distance/ Sightline
- 1 Easement for Slopes Supporting Highway
- 1 Easement for Installation & Maintenance of Bus Shelter & Appurtenances



Division of Rights of Way

Function: Acquire all property/property rights necessary for the project. <u>Relevant Laws</u>

State of Connecticut

• C.G.S. Section 13a-73 & 13a-98e

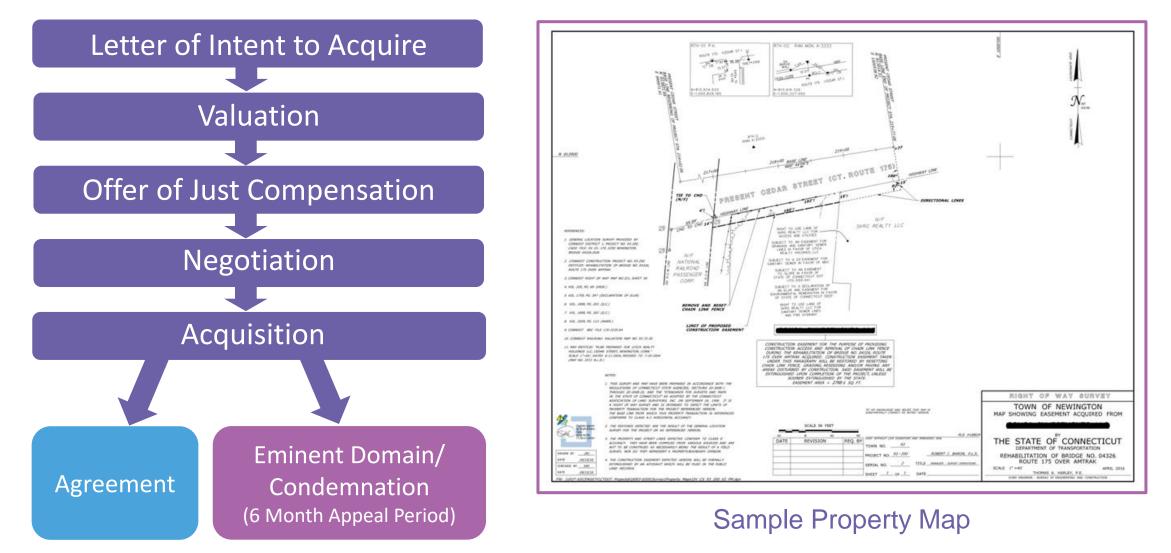
Federal

• Uniform Relocation Assistance & Real Properties Acquisition Policies Act of 1970, as amended.



ROW – Acquisition Process

HNTB





Project Cost

Construction Cost: \$20,805,400 \$630,000 ROW Cost:

Total: \$21,435,400

188 188

80% Federally Funded (STBG) 20% State Funded





Public Outreach



Fact Sheets sent to Residents & Businesses:

- South Main St.
- West Liberty St.
- East Liberty St.
- Bank St.
- Meadow St.
- East Clay St.
- West Clay St.
- Bond St.
- Mill St.

Field Meeting with Stake Holders:

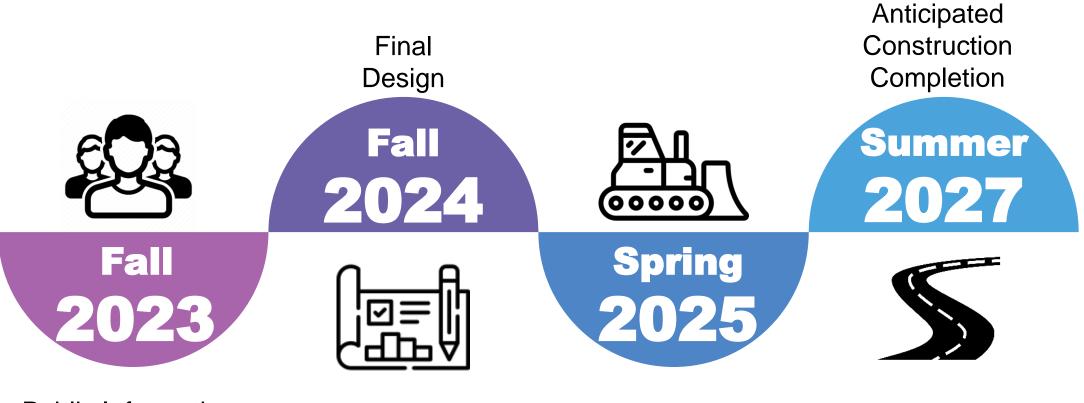
- Home Depot
- Jarjura's
- Saint Anne Church
- Exxon Gas Station

Conceptual Public Information Meeting/CEPA Scoping Meeting

Meeting held March 23, 2023



Next Steps



Public Information Meeting

HNTB

Begin Construction



Thank You